

CITY OF ELK GROVE TRAILS COMMITTEE

Mark Mendenhall, Chair Sharon Anderson, Vice Chair Deana Donohue • Mark Doty • Erika Smith



Incorporated July 1, 2000

Web: www.elkgrovecity.org

REGULAR MEETING MONDAY, DECEMBER 21, 2020 AT 6:00 P.M.

Consistent with Executive Order N-35-20 issued on March 21, 2020, by the Governor of the State of California, this meeting will be conducted by teleconference only.

Members of the public who wish to provide public comment, or participate in the meeting either for matters not on the agenda or on a particular matter, are able to join the meeting by registering at:

https://zoom.us/webinar/register/WN dCCV5dA7S WSemukeKcFPA

AGENDA

- 1. CALL TO ORDER/ ROLL CALL
- 2. APPROVAL OF AGENDA
- 3. PUBLIC COMMENT

Members of the public may comment on matters that are not included on the agenda that the Trails Committee has jurisdiction over. Each speaker will be limited to one (1) three (3) minute comment opportunity.

- 4. APPROVAL OF MINUTES
 - 4.1 REGULAR MEETING MINUTES OF SEPTEMBER 21, 2020
- 5. DEVELOPMENT/CAPITAL IMPROVEMENT PROJECT REVIEW

The Trails Committee will review and provide input to staff regarding design features of projects as it pertains to the City's Bicycle, Pedestrian and Trails Master Plan.

5.1 BADER ROAD MAP PROJECT (PLNG20-013)

The proposed Project located at 8633 Bader Road (APN: 122-0240-001), consists of a Tentative Parcel Map to divide one existing 20-acre parcel into three parcels. A Class I multi-use trail is proposed to run along the north side of the property near the Laguna Creek channel heading south and running along Bader Road on the west side of the property. In addition, a Class III bike route is proposed to run along the west side of the Project site on Bader Road. There are no proposed changes to the BPTMP proposed Class 1 multi-use trail and the Class III bike route on the north and west sides of the Project site.

Recommendation: Review the project proposals and provide feedback to staff.

6. PROJECT UPDATES, INFORMATIONAL ITEMS AND PRESENTATIONS

NONE

7. FUTURE AGENDA ITEMS

The Trails Committee may provide direction to staff for future agenda items.

8. ADJOURNMENT

ADA COMPLIANCE STATEMENT

In compliance with the Americans with Disabilities Act, if you need special assistance to participate in this meeting, please contact the Secretary at (916) 478-3620 / TTY 888-435-6092. Notification 48 hours prior to the meeting will enable the City to make reasonable arrangements to ensure accessibility to this meeting.

Information on the Elk Grove Trails Committee is available on the internet at http://elkgrovecity.org/trails-committee/index.asp

TRAILS COMMITTEE

REGULAR MEETING MINUTES MONDAY, SEPTEMBER 21, 2020

The meeting was called to order by the Chair at 6:00 p.m. with the following participants:

Trails Committee Members Present: Chair Mark Mendenhall, Vice Chair Sharon Anderson and

Committee Members, Deana Donahue, Mark Doty and Erika

Smith (joined the meeting at 6:00 p.m.

Trails Committee Members Absent: None

Staff/Advisory Members:

Sandy Kyles, Planning Secretary Kevin Bewsey, CIP Manager

John Griffin, Senior Civil Engineer Kristin Parsons, Senior Civil Engineer Alan Glen, AECOM Principal Engineer Sarah Kirchgessner, Senior Planner

APPROVAL OF AGENDA

MOTION: M/S Doty/Anderson to approve the agenda. The motion passed by the following vote: Ayes: 5 (Anderson, Donohue, Doty, Mendenhall, Smith); Noes: 0; Absent: 0.

PUBLIC COMMENT

None.

APPROVAL OF MINUTES

MOTION: M/S Anderson/Doty to approve the Regular Meeting Minutes of June 15, 2020. The motion passed by the following vote: Ayes: 5 (Anderson, Donohue, Doty, Mendenhall, Smith); Noes: 0; Absent: 0.

DEVELOPMENT/CAPITAL IMPROVEMENT PROJECT REVIEW

ITEM 5.1 GRANT LINE ROAD PRECISE ROADWAY PLAN (WTR028): A CIP Project consists of Roadway Plan to determine widening alternatives and trail options. The location of the project is on Grant Line Road from Bond Road to Calvine Road.

Alan Glen presented a summary of the staff report and answered questions of the Committee relative to pedestrian safety including the use of warning signals. Mr. Glen advised that there is no mix of roundabout with signals.

Public Comment:

None

After a brief discussion, and with general hesitation, the Committee unanimously chose Option 1 with special requests to include pedestrian cautions.

ITEM 5.2 WATERMAN-BRINKMAN LOGISTICS CENTER (PLNG20-016): Two industrial/flex buildings located at 10000 Waterman Road and 9195 Brinkman Ct. APNs: 134-0100-041 and 134-0110-084 and -085 and near a multiuse trail proposed to run alongside the north of the Project.

Sarah Kirchgessner presented a summary of the staff report and, along with the Applicant Logan James, answered questions of the Committee relative to the trail alignment at crossings, trails connections and intersection control.

Public Comment:

None

The Commission suggested the trail be well planned out at the Waterman connection and provide room to get over the tracks. As the Committee expressed concerns with potential camping nuisances on the service road, Mr. James stated there would be a fence.

ITEM 5.3 TROJAN STORAGE II (PLNG20-018) / CAPITAL PROJECT WTL019- REVISIONS: A new personal storage facility and flex-warehouse spaces located on the corner of Big Horn Blvd. and Lewis Stein Rd. APN: 116-0012-065, and near the Laguna Creek Trail and Bruceville Sidewalk Improvement Project.

Sarah Kirchgessner and Kristin Parsons presented a summary of staff report and informed the Committee that the Project Applicant is proposing to relocate the multi-purpose trail alignment and that City Public Works staff agreed and is proposing realignment in a similar fashion.

After a lengthy discussion with staff about the proposed project and trail alignment, the Committee shared common visions of ideal uses for the site including commercial businesses with various food and drink shops, especially next to the beautiful Creekside. The committee unanimously felt the storage project was uncomplimentary to a site with a greater potential to serve as family entertainment uses and that and placement of the trail would be best along the creek; They did not support the proposed trail alignment option.

Public Comment:

None

While the Committee acknowledged the Project itself was not within their purview, but noted that since protecting trails is, by unanimous 5-0 roll call vote (Anderson, Donohue, Doty, Mendenhall, Smith) to a motion made by Doty and seconded by Anderson; they recommended the following changes be made to the trail alignments:

- 1. Keep the trail alignment along the south side of Laguna Creek, north of Trajan Storage
- 2. Place and bisect trail through the City Owner Housing Parcel (116-0012-064) to the north-east corner of Bruceville and Big Horn.
- 3. Remove sidewalk widening along east Bruceville (red on map) and keep east west section (purple on map)
- 4. Remove trail along east side of Lewis Stein Road (yellow segment)

PROJECT UPDATES, INFORMATIONAL ITEMS AND PRESENTATIONS

None

FUTURE AGENDA ITEMS

Minor CIP recommendations.

<u>ADJOURNMENT</u>

The meeting adjourned at 8:15 p.m.	
Prepared by Secretary, Sandy Kyles	
APPROVED:	



TRAILS COMMITTEE STAFF REPORT December 21, 2020



Project: 8633 BADER ROAD TPM PROJECT

FILE: PLNG20-013 LOCATION: 8633 Bader Road

APNs: 122-0240-001

STAFF: Kyra Killingsworth, Senior Planner

INTRODUCTION / BACKGROUND:

The Project consist of a Tentative Parcel Map to divide one existing 20-acre parcel into three parcels, ranging from 5-10 acres. As depicted in Figure 5.1 of the City of Elk Grove's Bicycle, Pedestrian and Trails Master Plan (BPTMP), a Class I multi-use trail is proposed to run along the north side of the property near the Laguna Creek channel of the Project site (APN:122-0240-001) heading south and running along Bader Road on the west side of the property. In addition, a Class III bike route is proposed to run along the west side of the Project site on Bader Road (see Figure 1 and 2).

The Project Applicant proposes no change to the BPTMP proposed Class 1 multi-use trail and the Class III bike route on the north and west sides of the Project site. The Applicant will show a 30 foot wide trail easement along the north and west side of the property, which is shown on the proposed Tentative Parcel Map (see Figure 2).

STAFF RECOMMENDATION:

City Staff would like feedback from the Trails Committee on the Applicant's proposed development as it pertains to implementing the City's bicycle and trails requirements.

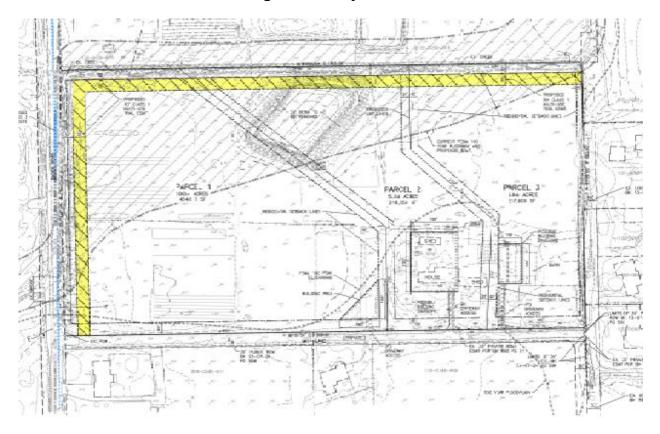
ATTACHMENT:

1. Project Plans dated October 12, 2020

Figure 1 - Trails Master Plan Context Map



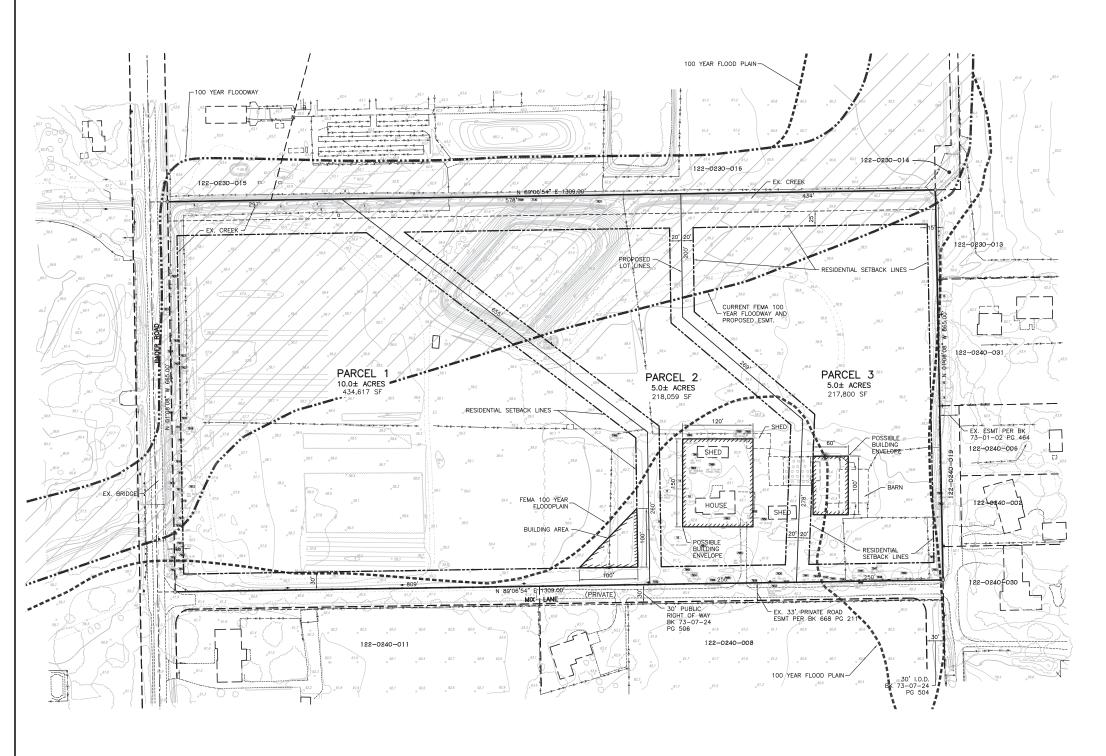
Figure 2 - Project Site



TOPOGRAPHY MAP BADER ROAD

BEING PARCEL B OF 7 PM 30 CITY of ELK GROVE, SACRAMENTO COUNTY, CALIFORNIA NOVEMBER, 2019

BAKER-WILLIAMS ENGINEERING GROUP





PROJECT DATA

OWNER/DEVELOPER

RAHAT SAIED 5101 TURNSBERRY COURT ELK GROVE, CALIFORNIA 95624 PH. (916) 698-1570

ENGINEER:

BAKER-WILLIAMS ENGINEERING GROUP 6020 RUTLAND DRIVE, SUITE 19 CARMICHAEL, CALIFORNIA 95608 PH. (916) 331-4336 FAX (916) 331-4430

ASSESSOR'S PARCEL NUMBER

ACREAGE:

20.44± ACRES GROSS 19.98± ACRES NET

EXISTING USE:

PROPOSED USE:

EXISTING ZONING

PROPOSED ZONING

NUMBER OF LOTS:

SEWER:

WATER SUPPLY:

FIRE PROTECTION

ELK GROVE COMMUNITY SERVICES DISTRICT 8820 ELK GROVE BLVD. SUITE 2, ELK GROVE, CA 95624 - (916) 685-9502

ELECTRIC SERVICE:

SMUD - (916) 732-5769 P.O. BOX 15830, SACRAMENTO, CA 95852 GAS SUPPLY:

P.G. & E. - (916) 386-50 5555 FLORIN PERKINS ROAD SACRAMENTO, CA 95826

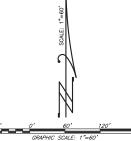
TELEPHONE SERVICE

CABLE TELEVISON

SCHOOL DISTRICT:

PARK DISTRICT:

PROPOSED IMPROVEMENTS:





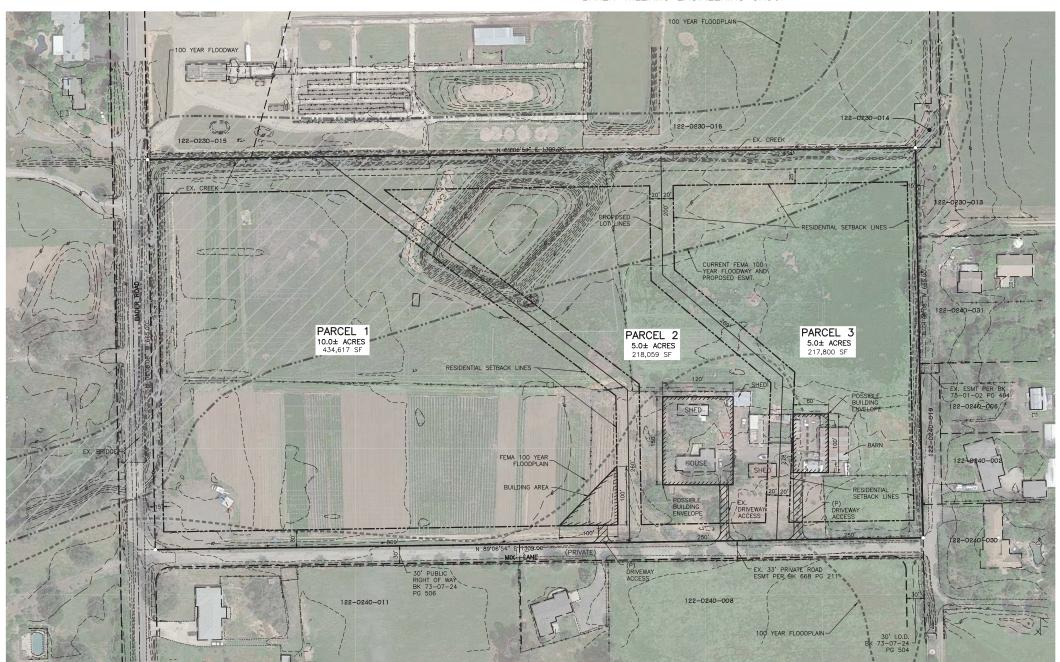
BAKER WILLIAMS ENGINEERING GROUP

JOB NO. 13-10-053

TENTATIVE PARCEL MAP BADER ROAD

BEING PARCEL B OF 7 PM 30 CITY of ELK GROVE, SACRAMENTO COUNTY, CALIFORNIA SEPTEMBER, 2020

BAKER-WILLIAMS ENGINEERING GROUP





VICINITY MAP

LEGAL DESCRIPTION: PROJECT DATA

BENCH MARK:
BENCHMARK USED FOR THIS SURVEY IS SACRAMENTO
COUNTY BENCH MARK 10-82, ELEVATION 68.09; NAVD 88
DATUM, BEING A 2° BRASS DISC AT THE BASE OF A STREET
LIGHT AT THE SOUTHEAST CORNER OF SHELDON ROAD
AND WILTON DAKS COURT

ACREAGE STATEMENT:
THE ACREAGE OF THE OVERALL PARCEL MAP IS 20.44
ACRES AS DETERMINED BY RECORD INFORMATION.

NOTE:

IHEREBY STATE THAT ALL EASEMENTS AS INDICATED IN
STEWART TITLE INSURANCE COMPANY TITLE REPORT NO.
12-0027748 DM DATED FEBRUARY 13, 2200 HAVE BEEN
SHOWN HEREON ANDIOR HAVE BEEN ACCOUNTED FOR IN
NOTES) PLACED HEREON. ALL EASEMENTS PROPOSED TO
BE ABANDONED OR QUITICAIMED ANDIOR ALL EASEMENTS
THAT CANNOT BE LOCATED ARE NOTED HEREON.

JOHN K. JEFFRIES L.S. 7820 LICENSE EXPIRES 12/31/2021

JOHN K. JEFFRIES L.S. 7820 LICENSE EXPIRES 12/31/2021

THAT PORTION OF THE SOUTHEAST 1/4 OF SECTION 21, TOWNSHIP 7, NORTH RANGE 6, EAST, M.D.B.&M., AS DESCRIBED AS: OWNER/DEVELOPER

FOR THE POINT OF BEGINNING COMMENCE AT THE 1/4 FOR THE POINT OF BEGINNING COMMENCE AT THE 1/4 SECTION CORNER COMMON TO SECTIONS 16 AND 21, TOWNSHIP 7, NORTH, RANGE 6, EAST M.D.B. 8, M., AND RUNNING THENCE SOUTHERLY ALONG THE 1/4 SECTION LINE 3318.0 FEET AND THENCE SOUTH 80°40° EAST 29.0 FEET, TO THE EASTERLY LINE OF THE LANDY ROAD, TO A POINT WHICH IS 085.0 FEET NORTHERLY OF THE SOUTHERLY LINE OF THE LANDS OF THE GEORGE L. HUNT ESTATES, THENCE FROM SAID POINT OF BEGINNING, RUNNING SOUTH 1874 OF EAST 1310.0 FEET, THENCE THENCE NORTH 80°40° WEST 1310.0 FEET TO THE COUNTY ROAD, THENCE SOUTHERLY ALONG SAID COUNTY ROAD, THENCE SOUTHERLY ALONG SEGINNING. ENGINEER:

BAKER—WILLIAMS ENGINEERING GROUP 6020 RUTLAND DRIVE, SUITE 19 CARMICHAEL, CALIFORNIA 95608 PH. (916) 331–4336 FAX (916) 331–4430 ASSESSOR'S PARCEL NUMBER

ACREAGE:

20.44± ACRES GROSS 19.98± ACRES NET

EXISTING USE:

PROPOSED USE:

EXISTING ZONING

PROPOSED ZONING:

NUMBER OF LOTS:

SEWER:

WATER SUPPLY:

DRAINAGE CITY OF ELK GROVE - (916) 683-711

FIRE PROTECTION

ELECTRIC SERVICE:

SMUD - (916) 732-5769 P.O. BOX 15830, SACRAMENTO, CA 95852

GAS SUPPLY: (IF AVAILABLE)

P.G. & E. - (916) 386-5013 5555 FLORIN PERKINS ROAD SACRAMENTO, CA 95826

TELEPHONE SERVICE:

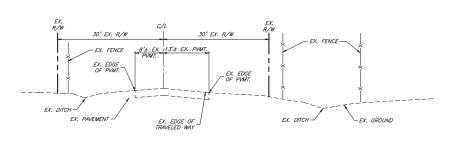
CABLE TELEVISON

FRONTIER COMMUNICATIONS — (916) 691—5612 9324 WEST STOCKTON BLVD. ELK GROVE, CA 95758

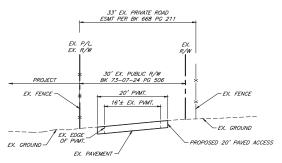
SCHOOL DISTRICT:

ELK GROVE UNIFIED SCHOOL DISTRIC

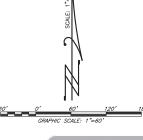
PROPOSED IMPROVEMENTS:



STREET SECTION BADER ROAD (RURAL)



STREET SECTION MIX LANE





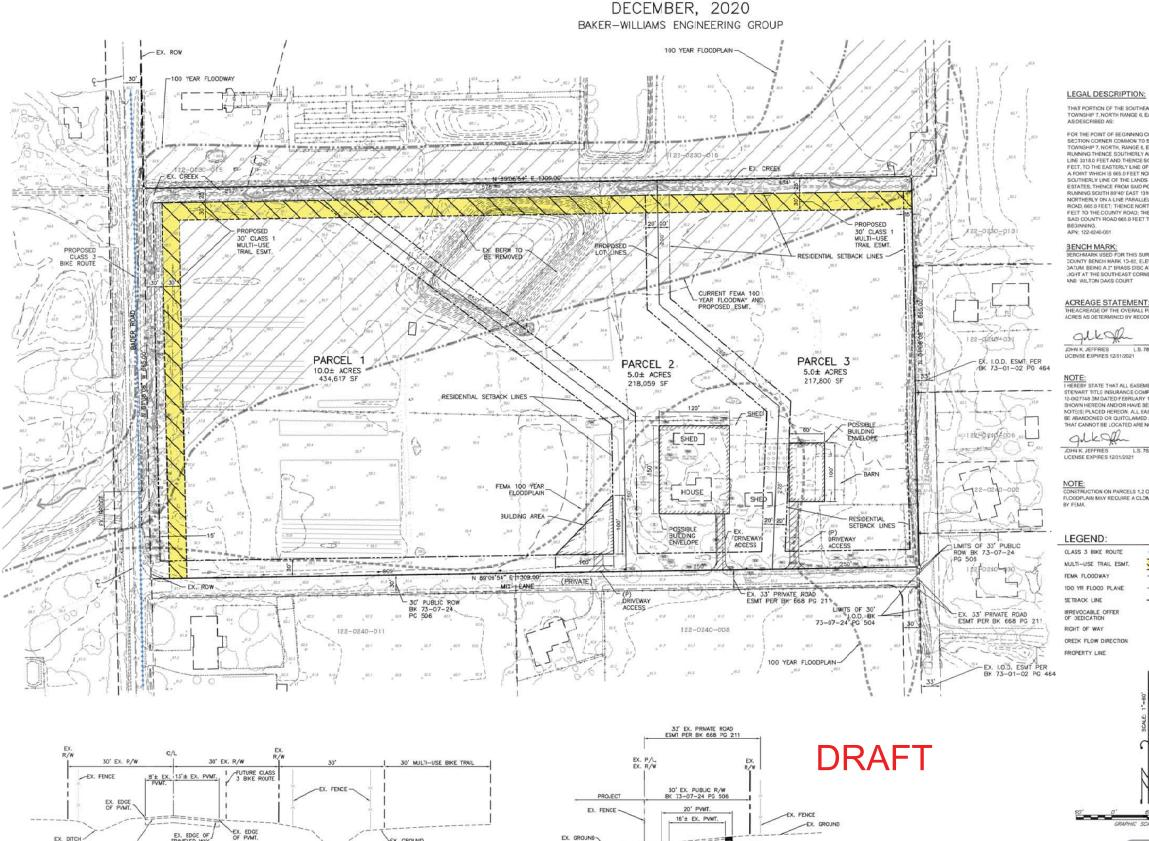
TENTATIVE PARCEL MAP BADER ROAD

BEING PARCEL B OF 7 PM 30

CITY of ELK GROVE, SACRAMENTO COUNTY, CALIFORNIA

PROPOSED 20' PAVED ACCESS

STREET SECTION MIX LANE



STREET SECTION BADER ROAD (RURAL)



VICINITY MAP

PROJECT DATA

FOR THE POINT OF EGINNING COMENCE AT THE 14 SECTION CORNER COMMENT SECTIONS 18 MIN 21. TOWNSHIP 7, NORTH, RANGE 6, EASTMO B. 8 MI. AND 21. TOWNSHIP 7, NORTH, RANGE 6, EASTMO B. 8 MI. AND 21. TOWNSHIP 7, NORTH, RANGE 6, EASTMO B. 8 MI. AND CHARLES SOUTH 89 40 EAST 29.0 FEET, TO THE CASTERIX! VILING OF THE COUNTY ROAD, TO A POINT WHICH 15 66.0 FEET NORTHERLY OF THE SOUTHERLY UND OF THE LANGE OF THE GENORY BEGINNING. AND CONTROL THE SELMENCE FROM SAID POINT DESIGNATION, CRANING SOUTH 96 40°E EAST 13100 FEET, THENCE FROM SECTION OF THE SECTION

BENCH MARK:
BERICHMARK USED FOR THIS SURVEY IS SACRAMENTO
COUNTY BENCH MARK 1D-R2. ELEVATION 98 05', MAVD 89
DATUM BENCO A 2" BRASS DISC ATTHE BASE OF A STREET
LICHT AT THE SOUTHEAST CORNER OF SHELDON ROAD
AND WILTON DAKS COURT.

ACREAGE STATEMENT: THEACREAGE OF THE OVERALL PARCEL MAP IS 20.44 ACRES AS DETERMINED BY RECORD INFORMATION.



NOTE:

I HEERBY STATE THAT ALL EASEMENTS AS INDICATED IN
STEVARY TITLE INSURANCE COMPANY TITLE REPORT NO.
12-00/2746 DM DATEO FEBRUARY 15, 2020 HAVE BEEN
PHOWN HERRON ANDIOR HAVE SEEN ACCOUNTED FOR N
NOTE(5) FLACED HERRON ALL EASEMENTS PROPOSED TO
BE PRANCHOOLE OR QUITICLAMED ANDIOR ALL EASEMENTS
THAT CANNOT BE LOCATED ARE NOTED HERRON.

JOHN K. JEFFRIES L.S. 7820 LICENSE EXPIRES 12/31/2021

CLASS 3 BIKE ROUTE 77777 NULTI-USE TRAIL ESMT. 100 YR FLOOD PLANE SETBACK LINE IRREVOCABLE OFFER OF DEDICATION

RIGHT OF WAY CREEK FLOW DIRECTION PROPERTY LINE

ENGINEER:

OWNER/DEVELOPER:

ASSESSOR'S PARCEL NUMBER

ACREAGE:

EXISTING USE:

PROPOSED USE:

EXISTING ZONING:

PROPOSED ZONING: NUMBER OF LOTS

SEWER:

WATER SUPPLY:

DRAINAGE

FIRE PROTECTION

ELECTRIC SERVICE:

SMUD - (916) 732-5769 P.O. BOX 15830, SACRAMENTO, CA 95852

GAS SUPPLY: (F AVAILABLE)

P.G. & E. - (916) 386-501; 5555 FLORIN PERKINS ROAD SACRAMENTO, CA 95826

TELEPHONE SERVICE

CABLE TELEVISON


FRONTER COMMUNICATIONS - (916) 691-5612 9324 WEST STOCKTON BLVD. ELK GROVE, CA 95758

SCHOOL DISTRICT:

ELK GROVE UNIFIED SCHOOL DISTRIC

ELK GROVE COMMUNITY SERVICES DISTRIC

PROPOSED IMPROVEMENTS:





BAKER WILLIAMS ENGINEERING GROUP